

View from corner Oxley Hwy / Udora Road to Oxley Park & Water Tank



View from Oxley Hwy / Bridge - path along river to Victoria Park



RV Dump Point near Water Tank (Council website)



View from Oxley Hwy - Entrance to Rest Area



View from Oxley Hwy - Rest Area (toilets)



Front gates from Udora Road to Victoria Park



Tennis courts viewed from main driveway



Main driveway looking west towards Victoria (main) Oval



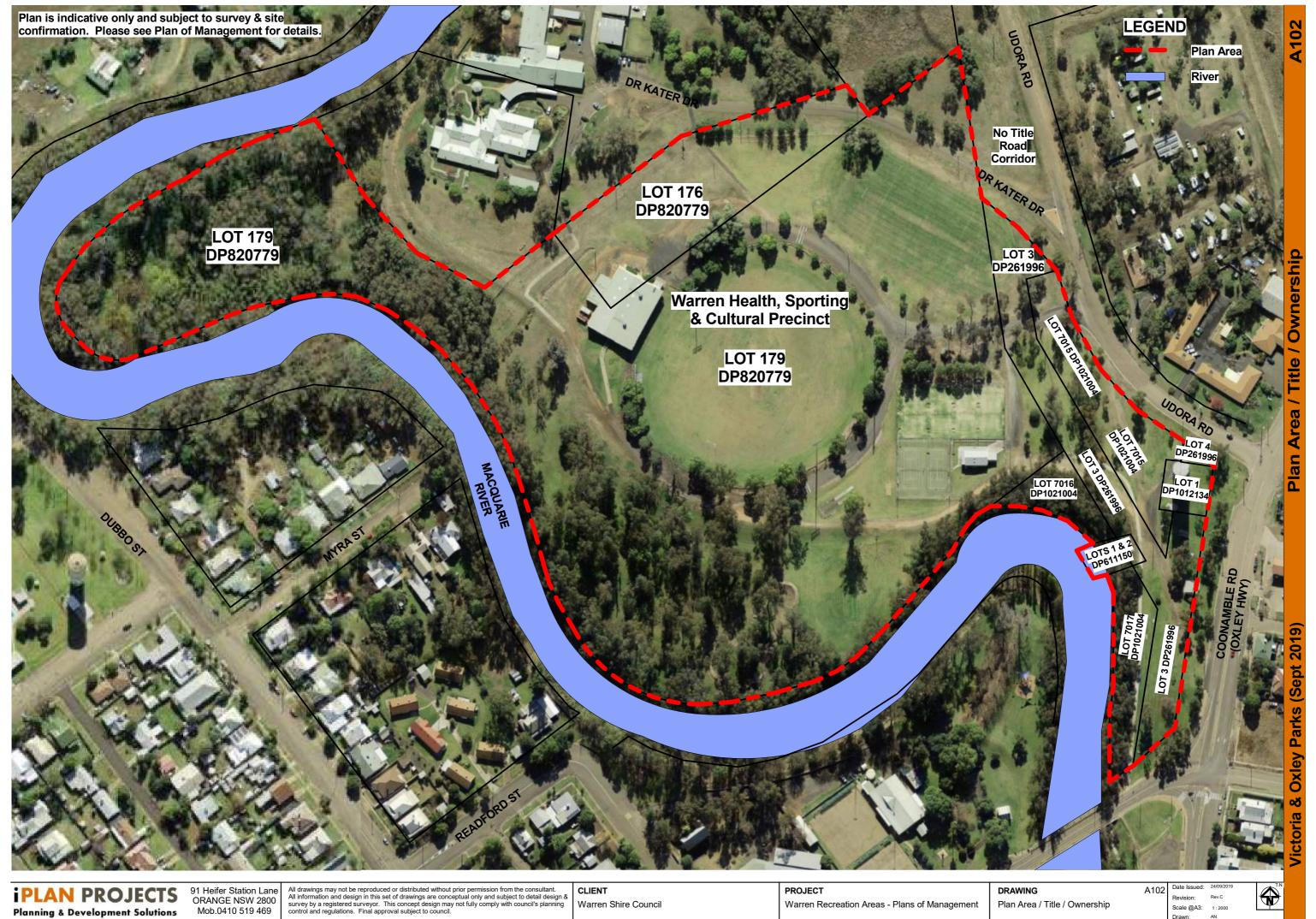
Victoria (main) Oval looking west

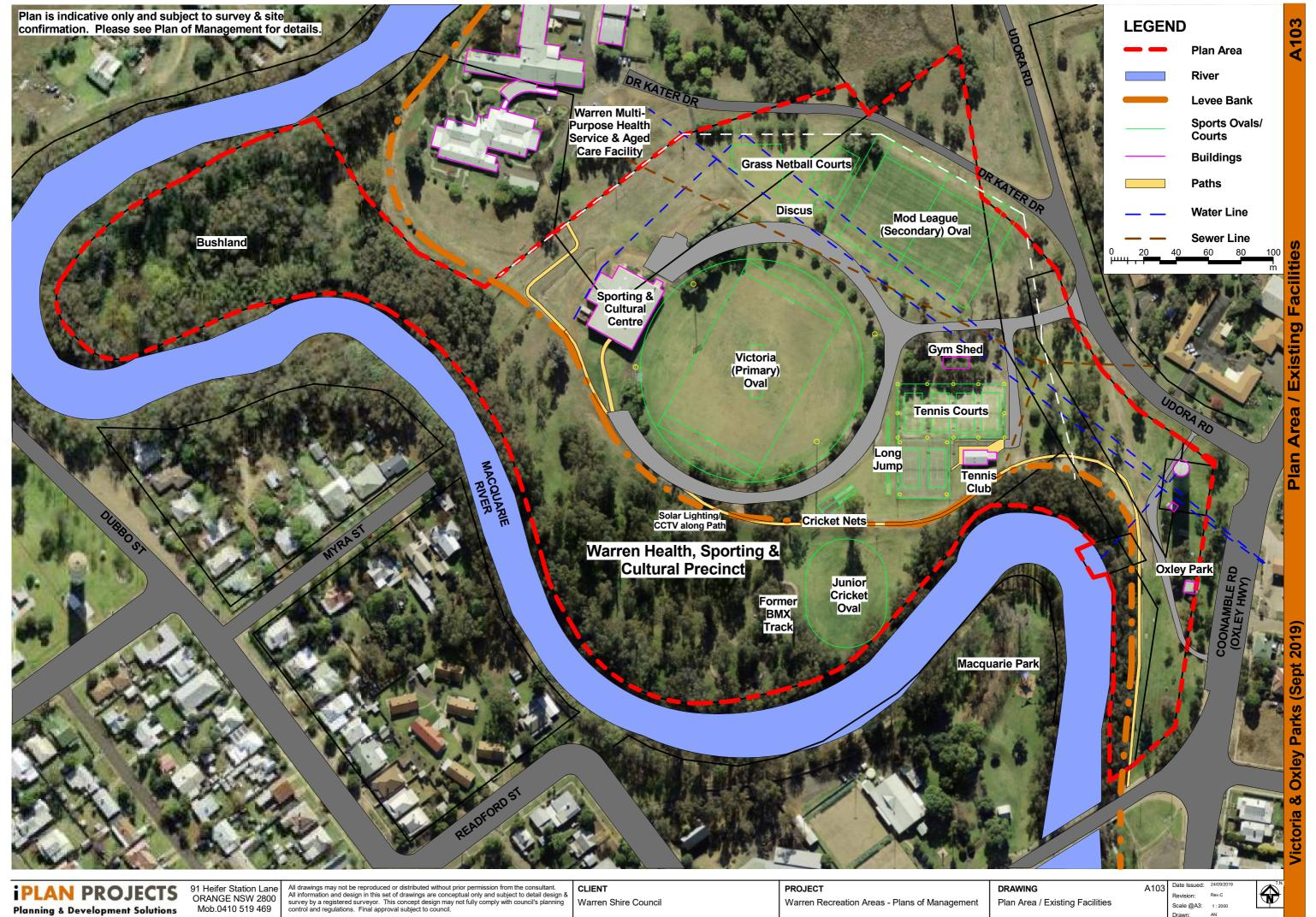


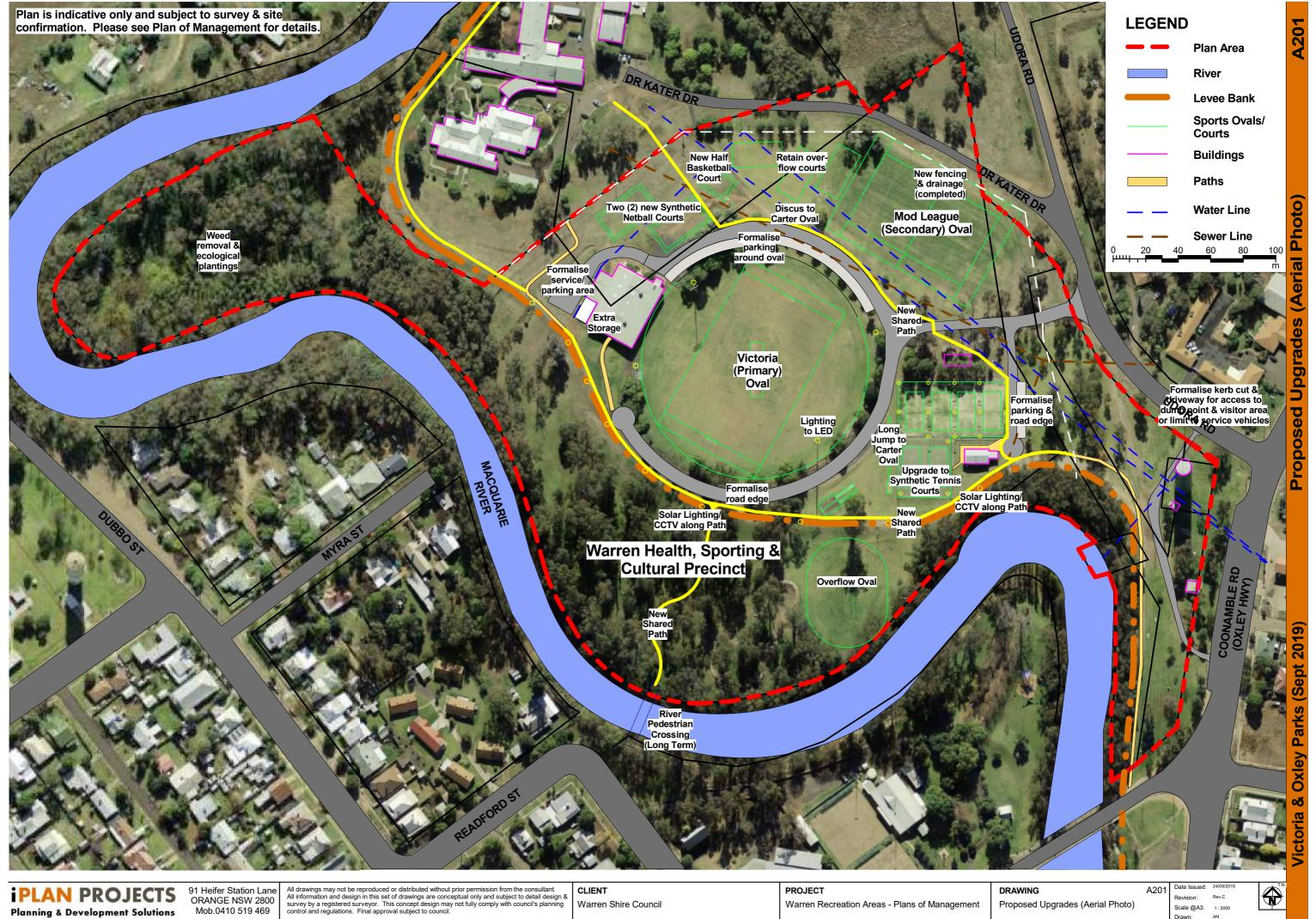
View across grass netball area towards sports centre

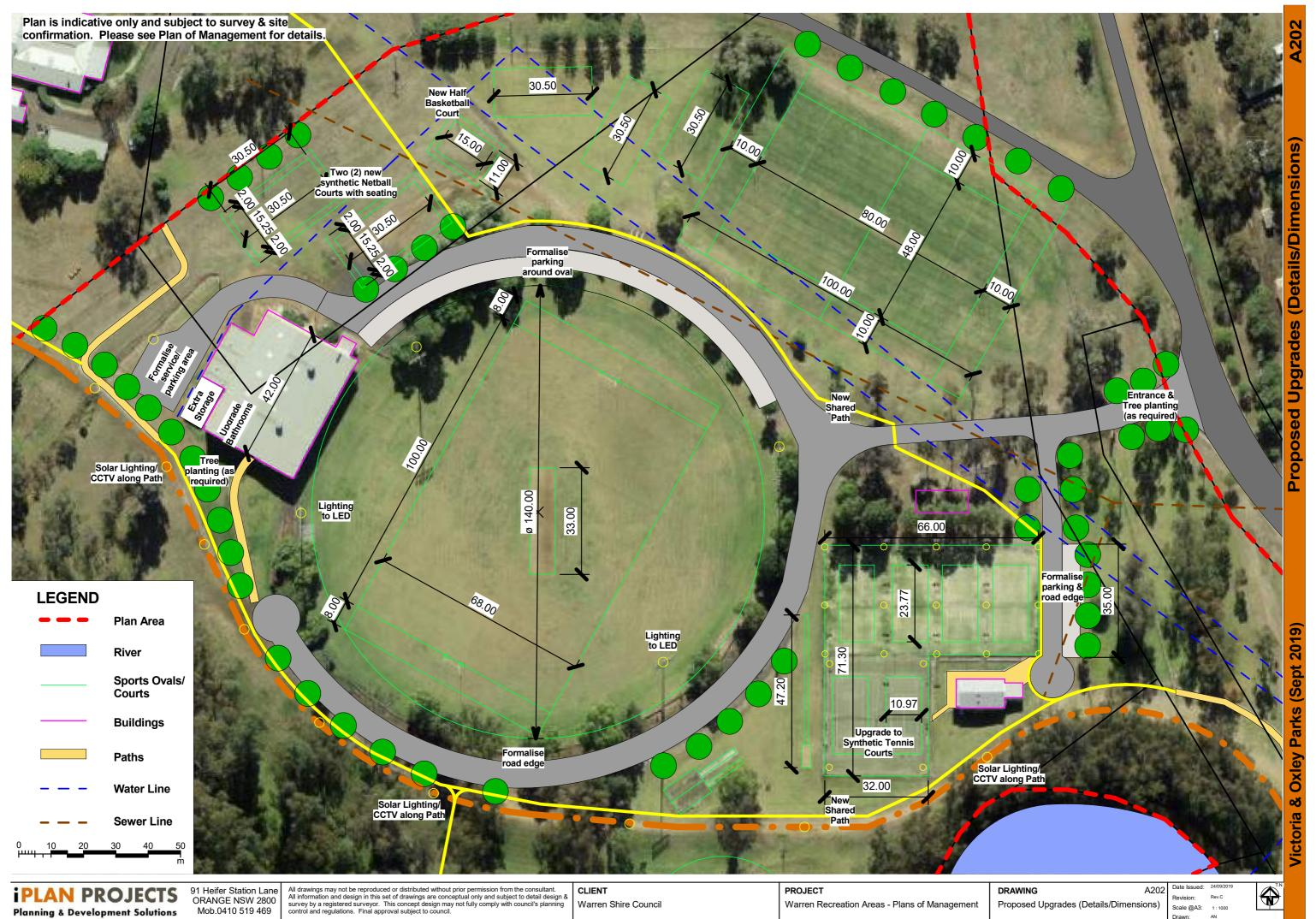


Former junior cricket oval adjacent to river (below levee bank)

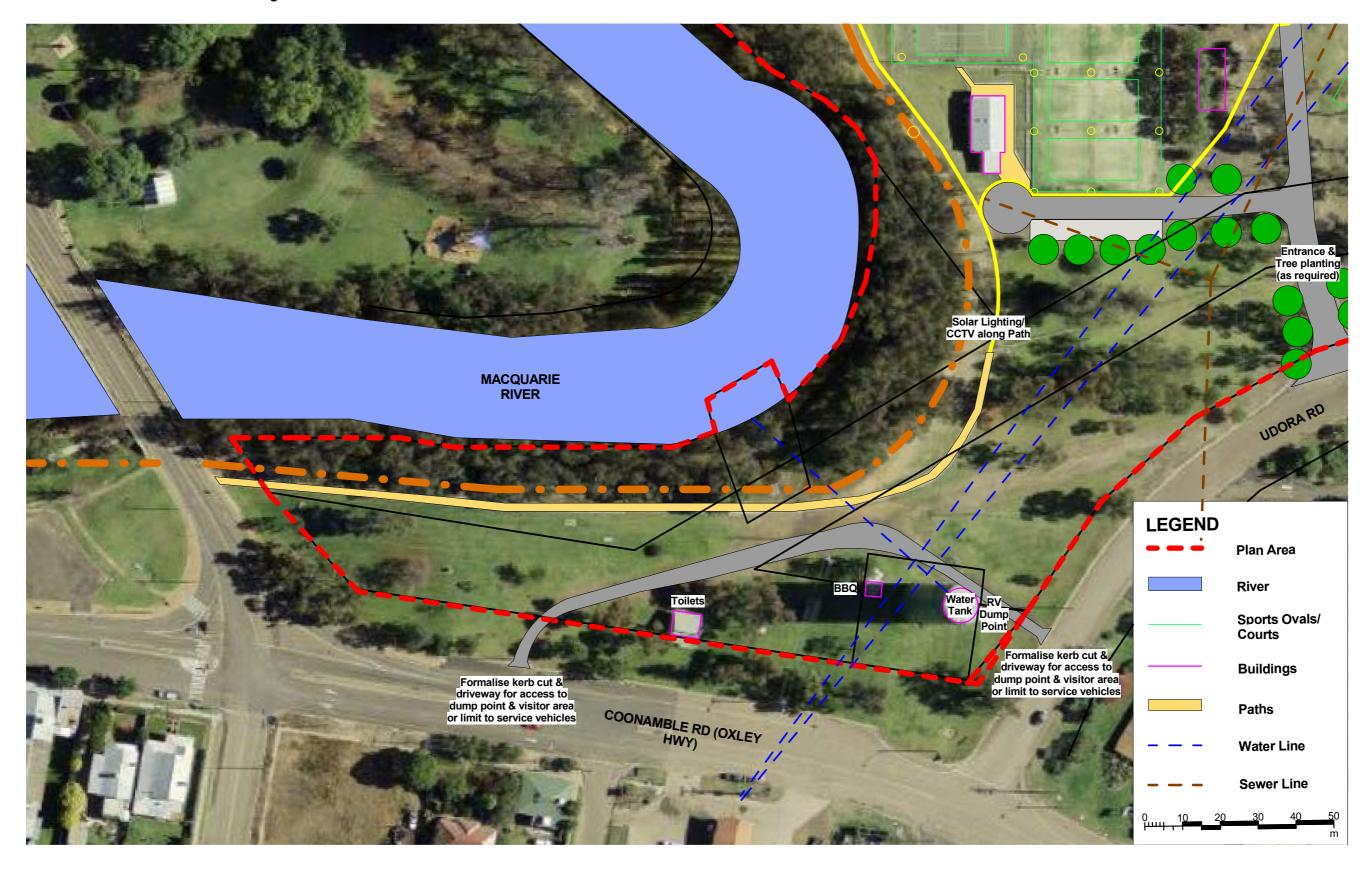








Plan is indicative only and subject to survey & site confirmation. Please see Plan of Management for details.



A203

Scale @A3: 1:1000



